# Monitoring, Compliance and Enforcement

# **Overview & Scrutiny Committee**

## **Case Studies**



## **Bradley Fulcher**

# **Planning Enforcement Officer**







Prioritisation Strategy: Initial Harm Assessment – Officer's Proforma

Reference No:	EN/24/00075
Nature of Problem:	Alleged breach of Condition 6 (Prohibition Of Burning Of Horse Manure Burning On Site). Unauthorised residential use of the land and the storage of Horse Boxes following grant of permission DC/23/02326.
Location:	Somersham Stud Pettaugh Lane Gosbeck Ipswich Suffolk IP6 9SE

### Harm Framework – Tier 1

Assessment to be undertaken on receipt of the report or after an initial visit. Where the reported allegation achieves a score of 3 or more, progress the investigation.

Where the reported allegation achieves a score of 2 or under, close with no further action taken. Points from the two matrices Table A and Table B set out below will be combined to achieve an overall score. Issues may cause harm in more than one category in Table A – the highest scoring 'harm' will be that which is used in the assessment score. Where the issue reported does not fit any given category a bespoke precautionary approach will be taken on the facts of the case having regard to the impact of the development on proper planning interests.

#### Table A

Significant harm (3 points)	Y/N
Unauthorised works to a listed building or ancient monument	
Development/changes of use with significant implications upon the continued health and	
wellbeing or amenity of the public in Babergh and Mid Suffolk, including	
industrial/commercial uses	
Development which has a significant impact upon amenity including residential amenity	
and risks causing unacceptable planning harm	
Unauthorised development where a material public impact is felt over a wide area.	
Breach of planning conditions which results in significant harm to public amenity	
Unauthorised works in progress to a tree protected by a tree preservation order or tree	
within a conservation area	
Non-compliance with pre-commencement environmental conditions	

Medium harm (2 points)	Y/N
Unauthorised development which would adversely affect the character and appearan	nce
of a conservation area or the setting of a listed building	
Unauthorised signage and advertisements with a material impact on wider public	
amenity	
Residential extensions which do not benefit from permitted development rights	
Any breach of planning control which is not of a temporary nature.	
Development which has a material impact upon amenity including residential amenit	y
Babergh District Council Mid Suffolk District Council	

Babergh District Council Endeavour House, 8 Russell Road, Ipswich, IP1 2BX Telephone (0300) 123 4000 planningenforcement@baberghmidsuffolk.gov.uk www.babergh.gov.uk Mid Suffolk District Council Endesvour House, 8 Russell Road, Ipswich, IP1 2BX Telephone (0300) 123 4000 planningenforcement@baberghmidsuffolk.gov.uk www.midsuffolk.gov.uk

Unauthorised buildings or outbuildings which results in material harm to public amenity	
Breach of planning conditions which results in material harm to public amenity	
Development of poor-quality design including housing, including large houses of multiple	
occupancy, flat conversions and residential use of outbuildings	
Unauthorised telecommunications equipment or satellite dishes or similar small-scale	
development on retail or commercial buildings with a visual impact in the street scene	
Unauthorised changes of use where the implications do not give rise to significant harm	
to amenity	

Low harm (1 point)	Y/N
Unauthorised signage and advertisements with limited public impact within a limited	
area	
Any breach of planning control which is of a temporary nature	
Development which has a limited impact upon amenity including residential amenity.	
Unauthorised fences walls and gates or similar small-scale building works which result in	
limited impact upon public amenity	
Breach of planning conditions which results in limited impact upon public amenity	Y
Unauthorised telecommunications equipment or satellite dishes or similar small-scale	
development on residential dwellings or industrial buildings	
Untidy land	

TABLE A – SCORE: 1

## Table B

Descriptor	(0)	(1)	(2)
Is the breach in a conservation area, AONB, SSSI, or similar?	х		
Is the property subject to an article 4 Direction?	х		
Is the untidy land causing an offensive smell / odour or health hazard?	x		
Has the untidy land been causing an issue for more than a month?	х		
Is a site visit required to determine the extent of harm?			х
Is there a highway safety issue?	х		
Is there a breach of a tree preservation order?	х		
Is this a statutory listed building?	х		

## TABLE B – SCORE: 2

TABLE A + TABLE B = ASSESSMENT SCORE: 3



Babergh District Council Endeavour House, 8 Russell Road, Ipswich, IP1 2BX Telephone (0300) 123 4000 planningenforcement@baberghmidsuffolk.gov.uk www.babergh.gov.uk











Prioritisation Strategy: Initial Harm Assessment - Officer's Proforma

Reference No:	EN/23/00023
Nature of Problem:	Alleged breach of Condition 4 (Construction Management Plan) of planning permission DC/20/03619.
Location:	Land North Of Bildeston Road Combs Suffolk

### Harm Framework - Tier 1

Assessment to be undertaken on receipt of the report or after an initial visit. Where the reported allegation achieves a score of 3 or more, progress the investigation.

Where the reported allegation achieves a score of 2 or under, close with no further action taken. Points from the two matrices Table A and Table B set out below will be combined to achieve an overall score. Issues may cause harm in more than one category in Table A – the highest scoring 'harm' will be that which is used in the assessment score. Where the issue reported does not fit any given category a bespoke precautionary approach will be taken on the facts of the case having regard to the impact of the development on proper planning interests.

## Table A

Significant harm (3 points)	Y/N
Unauthorised works to a listed building or ancient monument	
Development/changes of use with significant implications upon the continued health and	
wellbeing or amenity of the public in Babergh and Mid Suffolk, including	
industrial/commercial uses	
Development which has a significant impact upon amenity including residential amenity	
and risks causing unacceptable planning harm	
Unauthorised development where a material public impact is felt over a wide area.	
Breach of planning conditions which results in significant harm to public amenity	
Unauthorised works in progress to a tree protected by a tree preservation order or tree	
within a conservation area	
Non-compliance with pre-commencement environmental conditions	

Medium harm (2 points)	Y/N
Unauthorised development which would adversely affect the character and appearance	
of a conservation area or the setting of a listed building	
Unauthorised signage and advertisements with a material impact on wider public	
amenity	
Residential extensions which do not benefit from permitted development rights	
Any breach of planning control which is not of a temporary nature.	
Development which has a material impact upon amenity including residential amenity	
Unauthorised buildings or outbuildings which results in material harm to public amenity	
Breach of planning conditions which results in material harm to public amenity	
Development of poor-quality design including housing, including large houses of multiple	
Babergh District Council Mid Suffolk District Council	

Babergh District Council Endeavour House, 8 Russell Road, Ipswich, IP1 28X Telephone (0300) 123 4000 planningenforcement@baberghmidsuffolk.gov.uk www.babergh.gov.uk Mid Suttolk District Council Endeavour House, 8 Russell Road, Ipswich, IP1 2BX Telephone (0300) 123 4000 planningenforcement@baberphmidsuffolk.gov.uk www.midsuffolk.gov.uk

occupancy, flat conversions and residential use of outbuildings	
Unauthorised telecommunications equipment or satellite dishes or similar small-scale	
development on retail or commercial buildings with a visual impact in the street scene	
Unauthorised changes of use where the implications do not give rise to significant harm	
to amenity	

Low harm (1 point)	Y/N
Unauthorised signage and advertisements with limited public impact within a limited	
area	
Any breach of planning control which is of a temporary nature	Y
Development which has a limited impact upon amenity including residential amenity.	
Unauthorised fences walls and gates or similar small scale building works which result in	
limited impact upon public amenity	
Breach of planning conditions which results in limited impact upon public amenity	
Unauthorised telecommunications equipment or satellite dishes or similar small-scale	
development on residential dwellings or industrial buildings	
Untidy land	

TABLE A – SCORE: 1

### Table B

Descriptor	(0)	(1)	(2)
Is the breach in a conservation area, AONB, SSSI, or similar?			
Is the property subject to an article 4 Direction?			
Is the untidy land causing an offensive smell / odour or health			
hazard?			
Has the untidy land been causing an issue for more than a month?			
Is a site visit required to determine the extent of harm?			х
Is there a highway safety issue?			×
Is there a breach of a tree preservation order?			
Is this a statutory listed building?			

TABLE B – SCORE: 4

TABLE A + TABLE B = ASSESSMENT SCORE: 5

Babergh District Council Endeavour House, 8 Russell Road, Ipswich, IP1 28X Telephone (0300) 123 4000 planningenforcement@baberghmidsuffolk.gov.uk www.babergh.gov.uk











## **Chloe Anderson**

# Senior Planning Enforcement Officer







Prioritisation Strategy: Initial Harm Assessment – Officer's Proforma

Reference No:	EN/21/00850
Nature of Problem:	Alleged construction of footpath not in accordance with Condition 3 (Landscaping Scheme) - Phase 1
	Roadway and Footpath. Planning Permission DC/20/02211.
Location:	Land South Of
	Barrells Road
	Thurston
	Suffolk

#### <u>Harm Framework – Tier 1</u>

Assessment to be undertaken on receipt of the report or after an initial visit. Where the reported allegation achieves a score of 3 or more, progress the investigation.

Where the reported allegation achieves a score of 2 or under, close with no further action taken. Points from the two matrices Table A and Table B set out below will be combined to achieve an overall score. Issues may cause harm in more than one category in Table A – the highest scoring 'harm' will be that which is used in the assessment score. Where the issue reported does not fit any given category a bespoke precautionary approach will be taken on the facts of the case having regard to the impact of the development on proper planning interests.

### <u>Table A</u>

Significant harm (3 points)	Y/N
Unauthorised works to a listed building or ancient monument	
Development/changes of use with significant implications upon the continued health and wellbeing or amenity of the public in Babergh and Mid Suffolk, including industrial/commercial uses	
Development which has a significant impact upon amenity including residential amenity and risks causing unacceptable planning harm	
Unauthorised development where a material public impact is felt over a wide area.	
Breach of planning conditions which results in significant harm to public amenity	
Unauthorised works in progress to a tree protected by a tree preservation order or tree within a conservation area	
Non-compliance with pre-commencement environmental conditions	

Medium harm (2 points)	Y/N
Unauthorised development which would adversely affect the character and appearance	
of a conservation area or the setting of a listed building	
Unauthorised signage and advertisements with a material impact on wider public	
amenity	
Residential extensions which do not benefit from permitted development rights	
Any breach of planning control which is not of a temporary nature.	
Development which has a material impact upon amenity including residential amenity	
Unauthorised buildings or outbuildings which results in material harm to public amenity	
Breach of planning conditions which results in material harm to public amenity	Y
Development of poor-quality design including housing, including large houses of multiple	
Babergh District Council Mid Suffolk District Council	

Endesvour House, B Russell Road, Ipswich, IP1 28X Telephone (0300) 123 4000 planningenforcement@baberghmidsuffolk.gov.uk www.babergh.gov.uk Mid Suffolk District Council Enderwour House, 8 Russell Road, Ipswich, IP12BX Telephone (0300) 123 4000 glanningenforcament@baberghmidsuffolk.gov.uk www.midsuffolk.gov.uk

occupancy, flat conversions and residential use of outbuildings	
Unauthorised telecommunications equipment or satellite dishes or similar small-scale	
development on retail or commercial buildings with a visual impact in the street scene	
Unauthorised changes of use where the implications do not give rise to significant harm	
to amenity	

Low harm (1 point)	Y/N
Unauthorised signage and advertisements with limited public impact within a limited	
area	
Any breach of planning control which is of a temporary nature	
Development which has a limited impact upon amenity including residential amenity.	
Unauthorised fences walls and gates or similar small scale building works which result in	
limited impact upon public amenity	
Breach of planning conditions which results in limited impact upon public amenity	
Unauthorised telecommunications equipment or satellite dishes or similar small-scale	
development on residential dwellings or industrial buildings	
Untidy land	

TABLE A - SCORE: 2

#### Table B

Descriptor	(0)	(1)	(2)
Is the breach in a conservation area, AONB, SSSI, or similar?			
Is the property subject to an article 4 Direction?			
Is the untidy land causing an offensive smell / odour or health			
hazard?			
Has the untidy land been causing an issue for more than a month?			
Is a site visit required to determine the extent of harm?			х
Is there a highway safety issue?			х
Is there a breach of a tree preservation order?			
Is this a statutory listed building?			

TABLE B – SCORE: 4

TABLE A + TABLE B = ASSESSMENT SCORE: 6

Babergh District Council
Endeavour House, 8 Russell Road, Ipswich, IP1 2BX
Telephone (0300) 123 4000
planningenforcement@baberghmidsuffolk.gov.uk
www.babergh.gov.uk









Prioritisation Strategy: Initial Harm Assessment – Officer's Proforma

Reference No:	EN/24/00037	
Nature of Problem:	Alleged unauthorised erection of a fence obstructing visibility.	
Location:	Tanglewood	
	The Street	
	Stonham Aspal	
	Stowmarket	
	Suffolk	
	IP14 6AL	

#### <u>Harm Framework – Tier 1</u>

Assessment to be undertaken on receipt of the report or after an initial visit. Where the reported allegation achieves a score of 3 or more, progress the investigation.

Where the reported allegation achieves a score of 2 or under, close with no further action taken. Points from the two matrices Table A and Table B set out below will be combined to achieve an overall score. Issues may cause harm in more than one category in Table A – the highest scoring 'harm' will be that which is used in the assessment score. Where the issue reported does not fit any given category a bespoke precautionary approach will be taken on the facts of the case having regard to the impact of the development on proper planning interests.

## <u>Table A</u>

Significant harm (3 points)	Y/N
Unauthorised works to a listed building or ancient monument	
Development/changes of use with significant implications upon the continued health and wellbeing or amenity of the public in Babergh and Mid Suffolk, including industrial/commercial uses	
Development which has a significant impact upon amenity including residential amenity and risks causing unacceptable planning harm	
Unauthorised development where a material public impact is felt over a wide area.	
Breach of planning conditions which results in significant harm to public amenity	
Unauthorised works in progress to a tree protected by a tree preservation order or tree within a conservation area	
Non-compliance with pre-commencement environmental conditions	

Medium harm (2 points)	Y/N
Unauthorised development which would adversely affect the character and appearance	
of a conservation area or the setting of a listed building	
Unauthorised signage and advertisements with a material impact on wider public	
amenity	
Residential extensions which do not benefit from permitted development rights	
Any breach of planning control which is not of a temporary nature.	
Development which has a material impact upon amenity including residential amenity	
Unauthorised buildings or outbuildings which results in material harm to public amenity	
Breach of planning conditions which results in material harm to public amenity	

Babergh District Council Endeavour House, 8 Russell Road, Ipswich, IP128X Telephone (0300) 123 4000 planningenforcement@baberghmidsufficik.gov.uk www.babergh.gov.uk Mid Suffolk District Council Endeavour House, 8 Russell Road, Ipswich, IP12BX Telephone (0300) 123 4000 planningenforcement@baberghmidsuffolk.gov.uk www.midsuffolk.gov.uk

Development of poor-quality design including housing, including large houses of multiple	
occupancy, flat conversions and residential use of outbuildings	
Unauthorised telecommunications equipment or satellite dishes or similar small-scale	
development on retail or commercial buildings with a visual impact in the street scene	
Unauthorised changes of use where the implications do not give rise to significant harm	
to amenity	

Low harm (1 point)	Y/N
Unauthorised signage and advertisements with limited public impact within a limited	
area	
Any breach of planning control which is of a temporary nature	
Development which has a limited impact upon amenity including residential amenity.	
Unauthorised fences walls and gates or similar small scale building works which result in	
limited impact upon public amenity	
Breach of planning conditions which results in limited impact upon public amenity	Y
Unauthorised telecommunications equipment or satellite dishes or similar small-scale	
development on residential dwellings or industrial buildings	
Untidy land	

TABLE A - SCORE: 1


## <u>Table B</u>

Table b			
Descriptor	(0)	(1)	(2)
Is the breach in a conservation area, AONB, SSSI, or similar?			
Is the property subject to an article 4 Direction?			
Is the untidy land causing an offensive smell / odour or health			
hazard?			
Has the untidy land been causing an issue for more than a month?			
Is a site visit required to determine the extent of harm?			
Is there a highway safety issue?			
Is there a breach of a tree preservation order?			
Is this a statutory listed building?			

TABLE B – SCORE: 0

TABLE A + TABLE B = ASSESSMENT SCORE: 1

Babergh District Council	Mid Suffolk District Council
Endeavour House, 8 Russell Road, Ipswich, IP1 2BX	Endeavour House, 8 Russell Road, Ipswich, IP1 2BX
Telephone (0300) 123 4000	Telephone (0300) 123 4000
planningenforcement@baberghmidsuffolk.gov.uk	planningenforcement@baberghmidsuffolk.gov.uk
www.babergh.gov.uk	www.midsuffolk.gov.uk





## **David Steel**

# Senior Planning Enforcement Officer





Prioritisation Strategy: Initial Harm Assessment - Officer's Proforma

Reference No:	EN/23/00669
Nature of Problem:	Alleged unauthorised works to a listed building. Removal of Grade II Listed Inn Sign in front (South) of White Horse Inn.
Location:	White Horse White Horse Hill Tattingstone Ipswich Suffolk IP9 2NU

#### Harm Framework - Tier 1

Assessment to be undertaken on receipt of the report or after an initial visit. Where the reported allegation achieves a score of 3 or more, progress the investigation.

Where the reported allegation achieves a score of 2 or under, close with no further action taken. Points from the two matrices Table A and Table B set out below will be combined to achieve an overall score. Issues may cause harm in more than one category in Table A – the highest scoring 'harm' will be that which is used in the assessment score. Where the issue reported does not fit any given category a bespoke precautionary approach will be taken on the facts of the case having regard to the impact of the development on proper planning interests.

#### Table A

TUNCA	
Significant harm (3 points)	Y/N
Unauthorised works to a listed building or ancient monument	Y
Development/changes of use with significant implications upon the continued health and	
wellbeing or amenity of the public in Babergh and Mid Suffolk, including	
industrial/commercial uses	
Development which has a significant impact upon amenity including residential amenity	
and risks causing unacceptable planning harm	
Unauthorised development where a material public impact is felt over a wide area.	
Breach of planning conditions which results in significant harm to public amenity	
Unauthorised works in progress to a tree protected by a tree preservation order or tree	
within a conservation area	
Non-compliance with pre-commencement environmental conditions	

Medium harm (2 points)	Y/N
Unauthorised development which would adversely affect the character and appearance	
of a conservation area or the setting of a listed building	
Unauthorised signage and advertisements with a material impact on wider public	
amenity	
Residential extensions which do not benefit from permitted development rights	
Any breach of planning control which is not of a temporary nature.	
Development which has a material impact upon amenity including residential amenity	
Unauthorised buildings or outbuildings which results in material harm to public amenity	
Breach of planning conditions which results in material harm to public amenity	

Babergh District Council Endeavour House, 8 Russell Road, Ipswich, IP1 28X Telephone (0300) 123 4000 planningenforcement@baberghmidsuffolk.gov.uk www.babergh.gov.uk Mid Suffolk District Council Endesvour House, & Russell Road, Ipswich, IP1 2BX Telephone (0300) 123 4000 planningenforcement@baberghmidsuffolk.gov.uk www.midsuffolk.gov.uk

Development of poor-quality design including housing, including large houses of multiple	Γ
occupancy, flat conversions and residential use of outbuildings	
Unauthorised telecommunications equipment or satellite dishes or similar small-scale	
development on retail or commercial buildings with a visual impact in the street scene	
Unauthorised changes of use where the implications do not give rise to significant harm	
to amenity	

Low harm (1 point)	Y/N
Unauthorised signage and advertisements with limited public impact within a limited	
area	
Any breach of planning control which is of a temporary nature	
Development which has a limited impact upon amenity including residential amenity.	
Unauthorised fences walls and gates or similar small scale building works which result in	
limited impact upon public amenity	
Breach of planning conditions which results in limited impact upon public amenity	
Unauthorised telecommunications equipment or satellite dishes or similar small-scale	
development on residential dwellings or industrial buildings	
Untidy land	

TABLE A – SCORE: 3


## Table B

Descriptor	(0)	(1)	(2)
Is the breach in a conservation area, AONB, SSSI, or similar?	Х		
Is the property subject to an article 4 Direction?	Х		
Is the untidy land causing an offensive smell / odour or health hazard?	х		
Has the untidy land been causing an issue for more than a month?	Х		
Is a site visit required to determine the extent of harm?			Х
Is there a highway safety issue?	Х		
Is there a breach of a tree preservation order?	Х		
Is this a statutory listed building?		Х	

TABLE B – SCORE: 3

TABLE A + TABLE B = ASSESSMENT SCORE: 6

Babergh District Council Endeavour House, 8 Russell Road, Ipswich, IP1 2BX Telephone (0300) 123 4000 planningenforcement@baberghmidsuffolk.gov.uk www.babergh.gov.uk

















## Prioritisation Strategy: Initial Harm Assessment - Officer's Proforma

Reference No:	EN/23/00353
Nature of Problem:	Alleged commencement of works on site prior to the access being constructed following grant of permission DC/20/04663.
ocation:	Land East Of The Constable Country Medical Centre Heath Road East Bergholt Suffolk

### Harm Framework – Tier 1

Assessment to be undertaken on receipt of the report or after an initial visit. Where the reported allegation achieves a score of 3 or more, progress the investigation.

Where the reported allegation achieves a score of 2 or under, close with no further action taken. Points from the two matrices Table A and Table B set out below will be combined to achieve an overall score. Issues may cause harm in more than one category in Table A – the highest scoring 'harm' will be that which is used in the assessment score. Where the issue reported does not fit any given category a bespoke precautionary approach will be taken on the facts of the case having regard to the impact of the development on proper planning interests.

### Table A

Significant harm (3 points)	Y/N
Unauthorised works to a listed building or ancient monument	
Development/changes of use with significant implications upon the continued health and	
wellbeing or amenity of the public in Babergh and Mid Suffolk, including	
industrial/commercial uses	
Development which has a significant impact upon amenity including residential amenity	
and risks causing unacceptable planning harm	
Unauthorised development where a material public impact is felt over a wide area.	
Breach of planning conditions which results in significant harm to public amenity	
Unauthorised works in progress to a tree protected by a tree preservation order or tree	
within a conservation area	
Non-compliance with pre-commencement environmental conditions	

Medium harm (2 points)		Y/N
Unauthorised development which would adverse	ly affect the character and appearance	
of a conservation area or the setting of a listed bu	uilding	
Unauthorised signage and advertisements with a	material impact on wider public	
amenity		
Residential extensions which do not benefit from	permitted development rights	
Any breach of planning control which is not of a to	emporary nature.	
Development which has a material impact upon a	menity including residential amenity	
Unauthorised buildings or outbuildings which res	ults in material harm to public amenity	
Breach of planning conditions which results in material harm to public amenity		Y
Babergh District Council	Mid Suffolk District Council	

Babergh District Council Endeavour House, 8 Russell Road, Ipswich, IP1 2BX Telephone (0300) 123 4000 planningenforcement@baberghmidsuffolk.gov.uk www.babergh.gov.uk Mid Suffolk District Council Endeavour House, 8 Russell Road, Ipswich, IP1 2BX Telephone (0300) 123 4000 glanningenforcement@baberghmidsuffolk.gov.uk www.midsuffolk.gov.uk

Development of poor-quality design including housing, including large houses of multiple	
occupancy, flat conversions and residential use of outbuildings	
Unauthorised telecommunications equipment or satellite dishes or similar small-scale	
development on retail or commercial buildings with a visual impact in the street scene	
Unauthorised changes of use where the implications do not give rise to significant harm	
to amenity	

Low harm (1 point)	Y/N
Unauthorised signage and advertisements with limited public impact within a limited	
area	
Any breach of planning control which is of a temporary nature	
Development which has a limited impact upon amenity including residential amenity.	
Unauthorised fences walls and gates or similar small scale building works which result in	
limited impact upon public amenity	
Breach of planning conditions which results in limited impact upon public amenity	
Unauthorised telecommunications equipment or satellite dishes or similar small-scale	
development on residential dwellings or industrial buildings	
Untidy land	

TABLE A – SCORE: 2

## Table B

Descriptor	(0)	(1)	(2)
Is the breach in a conservation area, AONB, SSSI, or similar?	х		
Is the property subject to an article 4 Direction?	х		
Is the untidy land causing an offensive smell / odour or health hazard?			
Has the untidy land been causing an issue for more than a month?	Х		
Is a site visit required to determine the extent of harm?			X
Is there a highway safety issue?			Х
Is there a breach of a tree preservation order?	х		
Is this a statutory listed building?	Х		

TABLE B – SCORE: 4

TABLE A + TABLE B = ASSESSMENT SCORE: 6

Babergh District Council Endeavour House, 8 Russell Road, Ipswich, IP1 2BX Telephone (0300) 123 4000 planningenforcement@baberghmidsuffolk.gov.uk www.babergh.gov.uk







## **Jon Gerrish**

## **Planning Enforcement Officer**







Prioritisation Strategy: Initial Harm Assessment - Officer's Proforma

Reference No:	EN/22/00243
Nature of Problem:	Alleged Section 215 - Collapsed wall (forming boundary of planning
	application site: DC/21/05089)
Location:	Rear Of 30 Market Hill
	Sudbury
	Suffolk
	CO10 2EN

#### Harm Framework – Tier 1

Assessment to be undertaken on receipt of the report or after an initial visit. Where the reported allegation achieves a score of 3 or more, progress the investigation.

Where the reported allegation achieves a score of 2 or under, close with no further action taken. Points from the two matrices Table A and Table B set out below will be combined to achieve an overall score. Issues may cause harm in more than one category in Table A – the highest scoring 'harm' will be that which is used in the assessment score. Where the issue reported does not fit any given category a bespoke precautionary approach will be taken on the facts of the case having regard to the impact of the development on proper planning interests.

### Table A

Significant harm (3 points)	Y/N
Unauthorised works to a listed building or ancient monument	
Development/changes of use with significant implications upon the continued health and	
wellbeing or amenity of the public in Babergh and Mid Suffolk, including	
industrial/commercial uses	
Development which has a significant impact upon amenity including residential amenity	
and risks causing unacceptable planning harm	
Unauthorised development where a material public impact is felt over a wide area.	
Breach of planning conditions which results in significant harm to public amenity	
Unauthorised works in progress to a tree protected by a tree preservation order or tree	
within a conservation area	
Non-compliance with pre-commencement environmental conditions	

Medium harm (2 points)	Y/N
Unauthorised development which would adversely affect the character and appearance	Y
of a conservation area or the setting of a listed building	
Unauthorised signage and advertisements with a material impact on wider public	
amenity	
Residential extensions which do not benefit from permitted development rights	
Any breach of planning control which is not of a temporary nature.	
Development which has a material impact upon amenity including residential amenity	
Unauthorised buildings or outbuildings which results in material harm to public amenity	
Breach of planning conditions which results in material harm to public amenity	
Development of poor-quality design including housing, including large houses of multiple	

Babergh District Council Endeavour House, 8 Russell Road, Ipswich, IP1 2BX Telephone (0300) 123 4000 planningenforcement@baberghmidsuffolk.gov.uk www.babergh.gov.uk Mid Suffolk District Council Endeavour House, 8 Russell Road, Ipswich, IP1 2BX Telephone (0300) 123 4000 planningenforcement@baberghmidsuffolk.gov.uk www.midsuffolk.gov.uk occupancy, flat conversions and residential use of outbuildings Unauthorised telecommunications equipment or satellite dishes or similar small-scale development on retail or commercial buildings with a visual impact in the street scene Unauthorised changes of use where the implications do not give rise to significant harm to amenity

Low harm (1 point)	Y/N
Unauthorised signage and advertisements with limited public impact within a limited	
area	
Any breach of planning control which is of a temporary nature	
Development which has a limited impact upon amenity including residential amenity.	
Unauthorised fences walls and gates or similar small scale building works which result in	
limited impact upon public amenity	
Breach of planning conditions which results in limited impact upon public amenity	
Unauthorised telecommunications equipment or satellite dishes or similar small-scale	
development on residential dwellings or industrial buildings	
Untidy land	

TABLE A – SCORE: 2

## Table B


Descriptor	(0)	(1)	(2)
Is the breach in a conservation area, AONB, SSSI, or similar?		Y	
Is the property subject to an article 4 Direction?			
Is the untidy land causing an offensive smell / odour or health hazard?			
Has the untidy land been causing an issue for more than a month?		Y	
Is a site visit required to determine the extent of harm?			Y
Is there a highway safety issue?			
Is there a breach of a tree preservation order?			
Is this a statutory listed building?		Y	

TABLE B - SCORE: 5

7

TABLE A + TABLE B = ASSESSMENT SCORE:

Babergh District Council Endeavour House, 8 Russell Road, Ipswich, IP1 2BX Telephone (0300) 123 4000 planningerörcement@baberghmidsuffolk.gov.uk www.babergh.gov.uk











Reference No:	EN/23/00298
Nature of Problem:	Alleged non-compliance with approved plans following grant of planning
	permission DC/21/05957.
Location:	Appleberry House

Location.	Appreventy house
	Folly Lane
	Lawshall
	Bury St Edmunds
	Suffolk
	IP29 4TH

## Harm Framework - Tier 1

planningenforcement@baberghmidsuffolk.gov.uk

www.babergh.gov.uk

Assessment to be undertaken on receipt of the report or after an initial visit. Where the reported allegation achieves a score of 3 or more, progress the investigation.

Where the reported allegation achieves a score of 2 or under, close with no further action taken. Points from the two matrices Table A and Table B set out below will be combined to achieve an overall score. Issues may cause harm in more than one category in Table A - the highest scoring 'harm' will be that which is used in the assessment score. Where the issue reported does not fit any given category a bespoke precautionary approach will be taken on the facts of the case having regard to the impact of the development on proper planning interests.

## Table A

Significant harm (3 points)	Y/N
Unauthorised works to a listed building or ancient monument	
Development/changes of use with significant implications upon the continued health and	
wellbeing or amenity of the public in Babergh and Mid Suffolk, including	
industrial/commercial uses	
Development which has a significant impact upon amenity including residential amenity	
and risks causing unacceptable planning harm	
Unauthorised development where a material public impact is felt over a wide area.	
Breach of planning conditions which results in significant harm to public amenity	
Unauthorised works in progress to a tree protected by a tree preservation order or tree	
within a conservation area	
Non-compliance with pre-commencement environmental conditions	

Medium harm (2 points)	Y/	Ν
Unauthorised development which would adversely	affect the character and appearance	
of a conservation area or the setting of a listed building		
Unauthorised signage and advertisements with a m	naterial impact on wider public	
amenity		
Residential extensions which do not benefit from permitted development rights		
Any breach of planning control which is not of a ter	mporary nature. Y	
Development which has a material impact upon amenity including residential amenity		
Unauthorised buildings or outbuildings which results in material harm to public amenity		
Breach of planning conditions which results in material harm to public amenity		
Babergh District Council	Mid Suffolk District Council	_
Endeavour House, 8 Russell Road, Ipswich, IP1 2BX	Endeavour House, 8 Russell Road, Ipswich, IP1 2BX	
Telephone (0300) 123 4000	Telephone (0300) 123 4000	

(0300) 123 4000 Telephone planningenforcement@baberghmidsuffolk.gov.uk www.midsuffolk.gov.uk

Development of poor-quality design including housing, including large houses of multiple	
occupancy, flat conversions and residential use of outbuildings	
Unauthorised telecommunications equipment or satellite dishes or similar small-scale	
development on retail or commercial buildings with a visual impact in the street scene	
Unauthorised changes of use where the implications do not give rise to significant harm	
to amenity	

Low harm (1 point)	Y/N
Unauthorised signage and advertisements with limited public impact within a limited	
area	
Any breach of planning control which is of a temporary nature	
Development which has a limited impact upon amenity including residential amenity.	
Unauthorised fences walls and gates or similar small scale building works which result in	
limited impact upon public amenity	
Breach of planning conditions which results in limited impact upon public amenity	
Unauthorised telecommunications equipment or satellite dishes or similar small-scale	
development on residential dwellings or industrial buildings	
Untidy land	

TABLE A - SCORE: 2


## Table B


Descriptor	(0)	(1)	(2)
Is the breach in a conservation area, AONB, SSSI, or similar?			
Is the property subject to an article 4 Direction?			
Is the untidy land causing an offensive smell / odour or health hazard?			
Has the untidy land been causing an issue for more than a month?			
Is a site visit required to determine the extent of harm?			Y
Is there a highway safety issue?			
Is there a breach of a tree preservation order?			
Is this a statutory listed building?			

TABLE B - SCORE: 2

TABLE A + TABLE B = ASSESSMENT SCORE: 4

Babergh District Council Endeavour House, 8 Russell Road, Ipswich, IP1 2BX Telephone (0300) 123 4000 planningenforcement@baberghmidsuffolk.gov.uk www.babergh.gov.uk







## **Carmel Driscoll**

# **Principal Planning Enforcement Officer**









Reference No:	EN/23/00680
Nature of Problem:	Alleged unauthorised tree felling within a Conservation Area.
ocation:	Hill Cottage
	High Street
	Coddenham
	Ipswich
	Suffolk
	IP6 9PN

#### Harm Framework – Tier 1

Assessment to be undertaken on receipt of the report or after an initial visit. Where the reported allegation achieves a score of 3 or more, progress the investigation.

Where the reported allegation achieves a score of 2 or under, close with no further action taken. Points from the two matrices Table A and Table B set out below will be combined to achieve an overall score. Issues may cause harm in more than one category in Table A – the highest scoring 'harm' will be that which is used in the assessment score. Where the issue reported does not fit any given category a bespoke precautionary approach will be taken on the facts of the case having regard to the impact of the development on proper planning interests.

### Table A

Significant harm (3 points)	Y/N
Unauthorised works to a listed building or ancient monument	
Development/changes of use with significant implications upon the continued health and	
wellbeing or amenity of the public in Babergh and Mid Suffolk, including	
industrial/commercial uses	
Development which has a significant impact upon amenity including residential amenity	
and risks causing unacceptable planning harm	
Unauthorised development where a material public impact is felt over a wide area.	
Breach of planning conditions which results in significant harm to public amenity	
Unauthorised works in progress to a tree protected by a tree preservation order or tree	Y
within a conservation area	
Non-compliance with pre-commencement environmental conditions	

Medium harm (2 points)	Y/N
Unauthorised development which would adversely affect the character and appearance	
of a conservation area or the setting of a listed building	
Unauthorised signage and advertisements with a material impact on wider public	
amenity	
Residential extensions which do not benefit from permitted development rights	
Any breach of planning control which is not of a temporary nature.	
Development which has a material impact upon amenity including residential amenity	
Unauthorised buildings or outbuildings which results in material harm to public amenity	
Breach of planning conditions which results in material harm to public amenity	

Babergh District Council Endeavour House, 8 Russell Road, Ipswich, IP1 28X Telephone (0300) 123 4000 planningenforcement@baberghmidsuffolk.gov.uk www.babergh.gov.uk Mid Suffolk District Council Endeavour House, 8 Russell Road, Ipswich, IP1 2BX Telephone (0300) 123 4000 planningenforcement@baberghmidsuffolk.gov.uk www.midsuffolk.gov.uk

Development of poor-quality design including housing, including large houses of multiple	
occupancy, flat conversions and residential use of outbuildings	
Unauthorised telecommunications equipment or satellite dishes or similar small-scale	
development on retail or commercial buildings with a visual impact in the street scene	
Unauthorised changes of use where the implications do not give rise to significant harm	
to amenity	

Low harm (1 point)	Y/N
Unauthorised signage and advertisements with limited public impact within a limited	
area	
Any breach of planning control which is of a temporary nature	
Development which has a limited impact upon amenity including residential amenity.	
Unauthorised fences walls and gates or similar small scale building works which result in	
limited impact upon public amenity	
Breach of planning conditions which results in limited impact upon public amenity	
Unauthorised telecommunications equipment or satellite dishes or similar small-scale	
development on residential dwellings or industrial buildings	
Untidy land	

TABLE A – SCORE: 3

## Table B

Descriptor	(0)	(1)	(2)
Is the breach in a conservation area, AONB, SSSI, or similar?		Y	
Is the property subject to an article 4 Direction?			
Is the untidy land causing an offensive smell / odour or health hazard?			
Has the untidy land been causing an issue for more than a month?			
Is a site visit required to determine the extent of harm?			Y
Is there a highway safety issue?			
Is there a breach of a tree preservation order?			
Is this a statutory listed building?			

TABLE B – SCORE: 3

TABLE A + TABLE B = ASSESSMENT SCORE: 6

Babergh District Council Endeavour House, 8 Russell Road, Ipswich, IP1 2BX Telephone (0300) 123 4000 planningenforcement@baberghmidsuffolk.gov.uk www.babergh.gov.uk









Prioritisation Strategy: Initial Harm Assessment - Officer's Proforma

Reference No:	
Nature of Problem:	
Location:	

## <u>Harm Framework – Tier 1</u>

Assessment to be undertaken on receipt of the report or after an initial visit. Where the reported allegation achieves a score of 3 or more, progress the investigation.

Where the reported allegation achieves a score of 2 or under, close with no further action taken. Points from the two matrices Table A and Table B set out below will be combined to achieve an overall score. Issues may cause harm in more than one category in Table A – the highest scoring 'harm' will be that which is used in the assessment score. Where the issue reported does not fit any given category a bespoke precautionary approach will be taken on the facts of the case having regard to the impact of the development on proper planning interests.

## <u>Table A</u>

Significant harm (3 points)	Y/N
Unauthorised works to a listed building or ancient monument	
Development/changes of use with significant implications upon the continued health and	
wellbeing or amenity of the public in Babergh and Mid Suffolk, including	
industrial/commercial uses	
Development which has a significant impact upon amenity including residential amenity	
and risks causing unacceptable planning harm	
Unauthorised development where a material public impact is felt over a wide area.	
Breach of planning conditions which results in significant harm to public amenity	
Unauthorised works in progress to a tree protected by a tree preservation order or tree	
within a conservation area	
Non-compliance with pre-commencement environmental conditions	

Medium harm (2 points)	Y/N
Unauthorised development which would adversely affect the character and appearance	
of a conservation area or the setting of a listed building	
Unauthorised signage and advertisements with a material impact on wider public	
amenity	
Residential extensions which do not benefit from permitted development rights	
Any breach of planning control which is not of a temporary nature.	
Development which has a material impact upon amenity including residential amenity	
Unauthorised buildings or outbuildings which results in material harm to public amenity	
Breach of planning conditions which results in material harm to public amenity	
Development of poor-quality design including housing, including large houses of multiple	
occupancy, flat conversions and residential use of outbuildings	
Unauthorised telecommunications equipment or satellite dishes or similar small-scale	
development on retail or commercial buildings with a visual impact in the street scene	

Babergh District Council Endeavour House, 8 Russell Road, Ipswich, IP1 28X Telephone \_\_\_\_\_(0300) 123 4000 planningenforcement@baberghunidsuffolk.gov.uk www.babergh.gov.uk Mid Suffolk District Council Endeavour House, 8 Russell Road, Ipswich, IP12BX Telephone (0300) 123 4000 glanningenforcement@baberghmidsuffolk.gov.uk www.midsuffolk.gov.uk Unauthorised changes of use where the implications do not give rise to significant harm to amenity

Low harm (1 point)	Y/N
Unauthorised signage and advertisements with limited public impact within a limited	
area	
Any breach of planning control which is of a temporary nature	
Development which has a limited impact upon amenity including residential amenity.	
Unauthorised fences walls and gates or similar small scale building works which result in	
limited impact upon public amenity	
Breach of planning conditions which results in limited impact upon public amenity	
Unauthorised telecommunications equipment or satellite dishes or similar small-scale	
development on residential dwellings or industrial buildings	
Untidy land	

TABLE A – SCORE:

## <u>Table B</u>

Descriptor	(0)	(1)	(2)
Is the breach in a conservation area, AONB, SSSI, or similar?			
Is the property subject to an article 4 Direction?			
Is the untidy land causing an offensive smell / odour or health			
hazard?			
Has the untidy land been causing an issue for more than a month?			
Is a site visit required to determine the extent of harm?			
Is there a highway safety issue?			
Is there a breach of a tree preservation order?			
Is this a statutory listed building?			

TABLE B – SCORE:

TABLE A + TABLE B = ASSESSMENT SCORE:

Babergh District Council Endeavour House, & Russell Road, Ipswich, IP1 2BX Telephone (0300) 123 4000 planningenforcement@baberghmidsuffolk.gov.uk www.babergh.gov.uk



